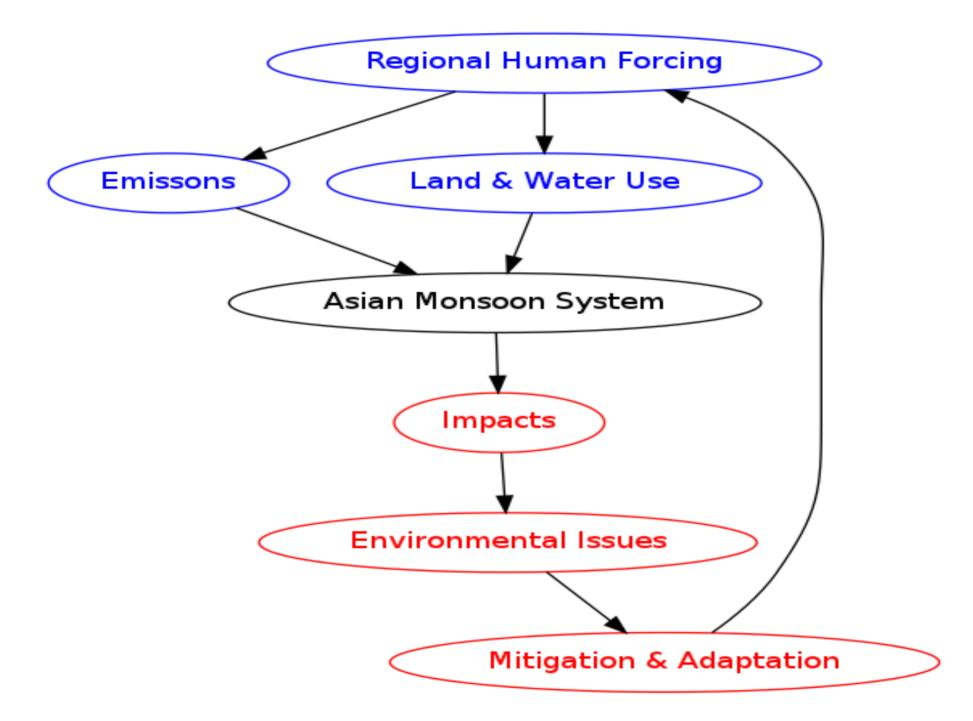
# Monsoon Asia Integrated Regional Study (MAIRS)

Future Asia Symposium, Kyoto, 14 December 2012



## Significance of Monsoon Asia

- World's highest mountains
- Heat source of Tibetan Plateau
- Seasonal monsoon affects water and food resources
- Range of natural hazards (TC to GLOF)
- Anthropogenic aerosols
- 3.6 billion people
- Rapid urbanisation
- Vulnerable coastal development



## **Integrated Studies**

- Integrated across
  - Disciplines
  - Sectors
  - Boundaries
  - Activities

Collaboration and capacity building across region

## **History of MAIRS**

- Commenced in 2006 under auspices of START
- Chair SSC: Congbin FU (2006-2010)
- IPO supported by CAS at IAP, Beijing
- Link to ESSP (Earth System Science Partnership)
- Review in 2010
- Commenced phase 2 in 2011

### **Organisation of MAIRS**

- Chair of SSC
  - Michael Manton
- Vice Chair of SSC
  - Tetsuzo Yasunari
- Director of IPO
  - Ailikun

### **MAIRS** Themes

- Multiple stresses in high mountain zones
- Vulnerable systems in dryland zones
- Rapid transformation in coastal zones
- Rapid development of urban zones
- Modelling and observations

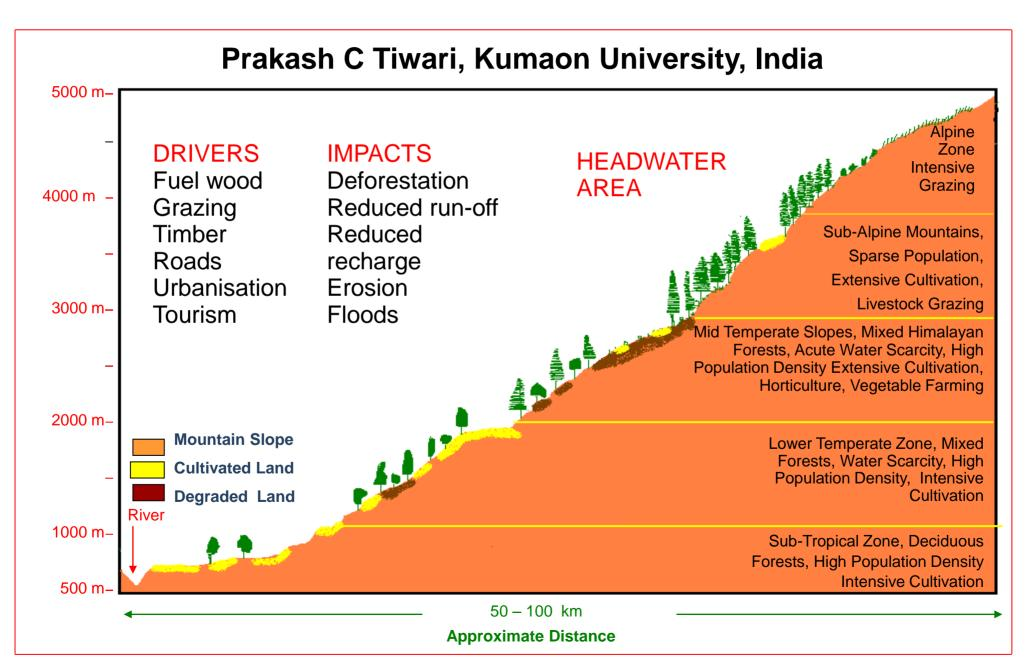
## **Key Questions for Themes**


• What are the major drivers for change and variability?

What are the vulnerabilities of communities and ecosystems?

What are the options for responding to those vulnerabilities?

#### Adaptation of Communities in Himalayan Headwaters to Environmental Change





# Community Responses & Adaptation

- 27% villages have replenished water sources through water conserving forestry and horticultural practices
- 25% villages managed depleting water through rainwater harvesting schemes based on local indigenous knowledge
- 19% families cultivated less water requiring and drought resistant food as well as cash crops
- 21% households altered traditional cropping pattern & adjusted crop rotation
- 11% households cultivated abandoned land
- 27% families relocated their agriculture.
- 7% families abandoned agriculture & switched over to secondary & tertiary activities
- 5% households out-migrated the region
- 11% decreased consumption of low productive and expensive food items

Prakash C Tiwari

## **Mountain Theme Workshops**

#### June 2012, Pokhara, Nepal

- Joint with International Centre for Integrated Mountain Development (ICIMOD)
- Drafted strategic plan
- Rio+20 call for development of mountain zones

#### • March 2013, Guangzhou, China

 Case studies in downstream region of Himalayas in Bangladesh; including AusAID adaptation projects (ANU & Monash), CAS international project on climate change in Koshi Basin

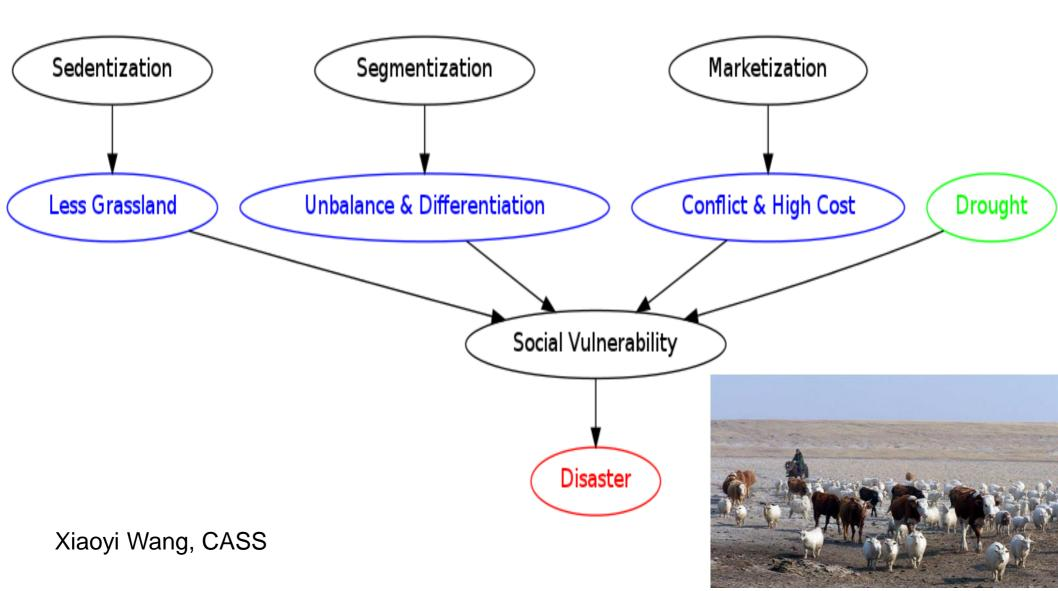
### Drought Impact on Rangeland Herders in Inner Mongolia

- Study by Xiaoyi Wang, CASS

- Pastoral village of 80 households
- 10,000 livestock
- Decade-long drought & rising temperature affected pasture & water availability
- Herders' incomes significantly reduced
- But there are social factors



## Social Factors interacting with Drought Impacts



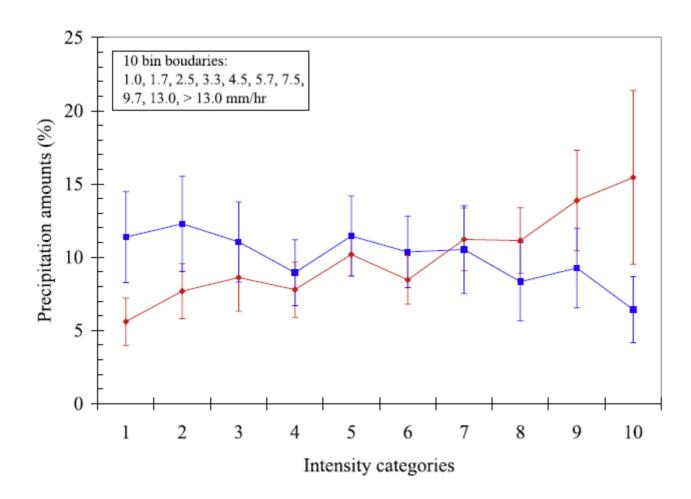
## **New Dryland Projects**

- CDKN project on "Climate Compatible Development in Dryland Systems of Mongolia and Surrounding Asian Systems", D. Ojima, K. Gavin and Chuluun, 2012-2014

- MOST international project "Disaster and risk management in Mongolian Plateau", Heqing HUANG, 2012-2015

- APN CAPaBLE: Capacity Building to Study and Address Climate Change-induced Extremes in Northern Asia (MAIRS-NEESPI joint activity)

## Impact of Warming on Precipitation



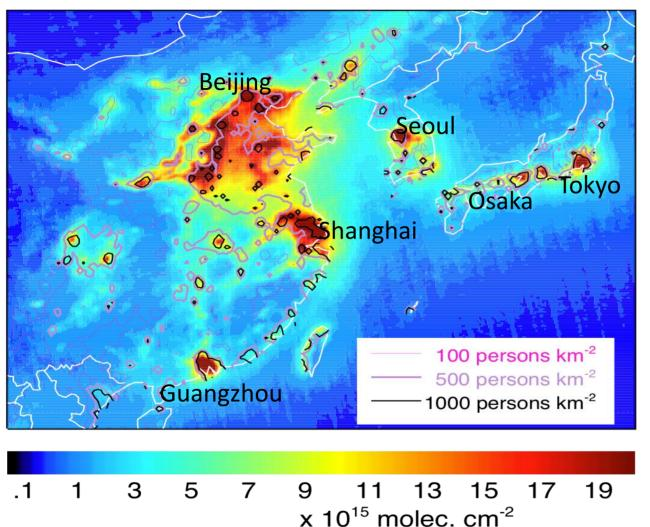
Comparison of precipitation intensity in Taiwan for the two coolest years (blue) and two warmest years (red) over the period 1961-2005

Find similar result for GPCP data

Response is larger than expected from Clausius-Clapeyron

S. Liu et al. (2009)

#### **Air Pollution in Mega-Cities**



Primary pollutant concentrations are expected to increase as:

 $\begin{array}{l} \textbf{C} \thicksim \textbf{N}^{\beta} \\ \text{where } \textbf{N} \text{: population} \\ \beta = 0 {-}1 \end{array}$ 

IGBP/IGAC Program

Parrish and Zhu, 2009, Science

## **Urban Projects**

- APN ARCP project: Development of an integrated climate change impact assessment tool for urban policy makers, 2012-2015

-Chinese Academy of Science/Netherlands Organization for Scientific Research: climate change and water supply in Pearl River Delta, 2011-2014

- JST-MOST joint program: Impact of Asian Megacity Development on Local to Global Climate Change, 2010-2013

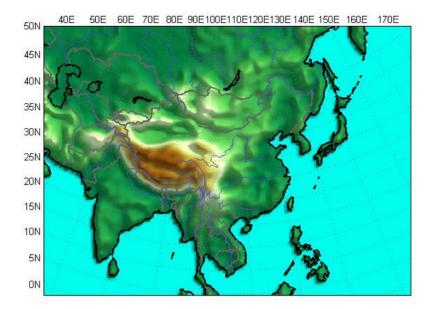
## **Modelling Studies**

- Regional Modelling Inter-comparison Project (RMIP)
- Land surface (ecosystem) modelling intercomparison (ADMIP)
- Regional urban climate modelling project (JST-MOST)

- Joint activity with WCRP CORDEX across monsoon Asia



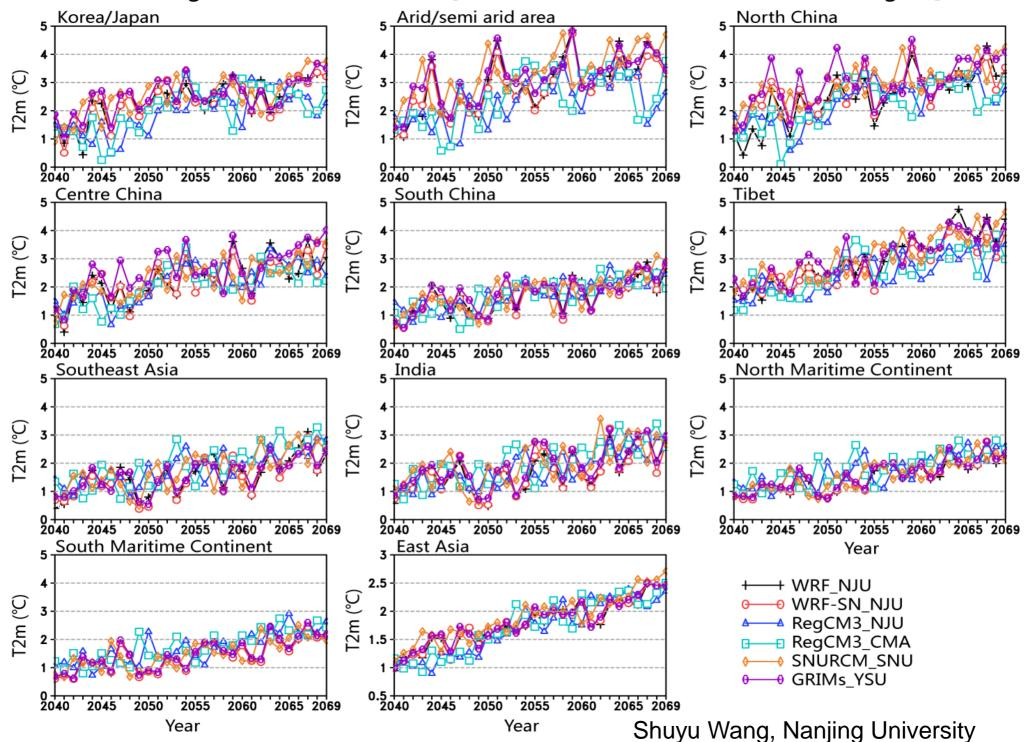
#### **RMIP Simulation Design**



Integration Domain: (45-165E, 0-45N) Resolution: 60KM (for whole area, downscaling to 30KM in some key areas) Participating Countries: China, Japan, Korea, Australia, US Regional Models: 6 models in RMIP II, and 9 models in RMIP III Simulation Periods: 1978-2000 for control, 2038-2070 for projection, A 2-year spin-up time is applied to both control and projection runs

Shuyu Wang, Nanjing University

Changes of Interannual T2m [A1B(2040-2069)-20C(1980-1999 averaged)]

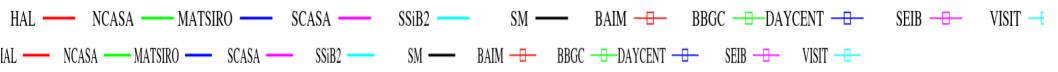


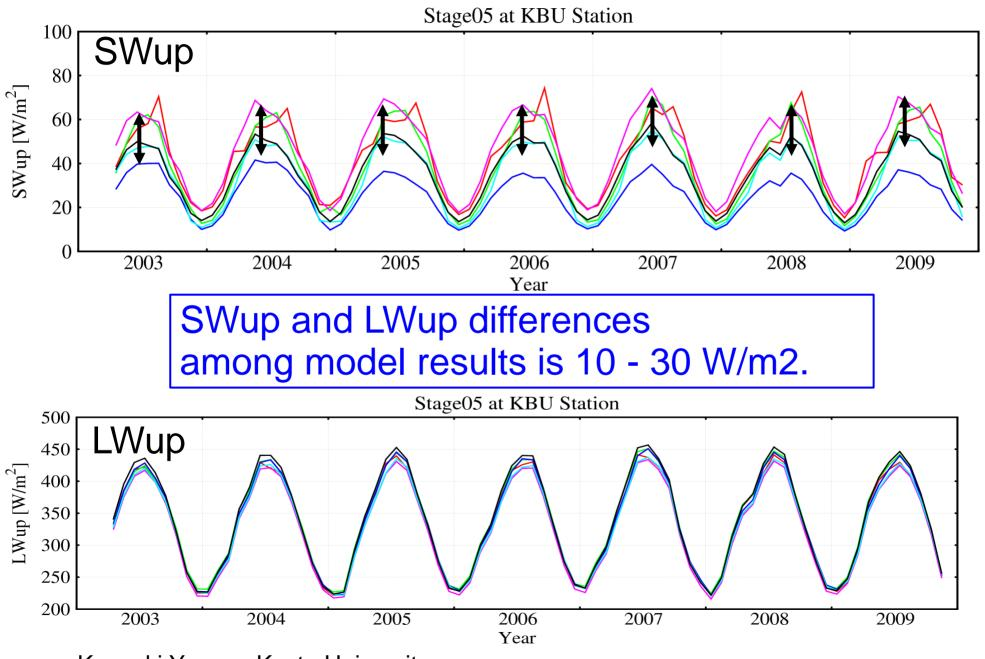
## **RMIP Activities**

- Regional projections for 2040-2070 with uncertainties
- Data sharing
- Development of integrated assessment tool for urban policy and planning (UrbanCLIM – Yinpeng Li)
- High-resolution precipitation events
- High-resolution urban simulations
- High-resolution mountain simulations in collaboration with ICIMOD

## Asian Dryland Model Intercomparison Project (ADMIP)

- Led by Jun Asanuma and Dennis Ojima
- Support from APN, MAIRS and MEXT-JSPS
- Few observations and relatively poor performance of LSM in Asian drylands
- Data from sites at Tongyu, China; Kherlen Bayan Ulaan, Mongolia (AsiaFlux)
- 7 LSMs and 7 TEMs from Japan, China, Korea, USA, Australia





Kazuaki Yorozu, Kyoto University

## Conclusions

- MAIRS has focus on key global change issues for monsoon Asia
- Developed links between research groups across region
- Established links across disciplines
- Established links between regional and global research
- Aims to provide regional connection for Future Earth Program



#### MAIRS Open Science Conference 2014 Future Earth in Asia

April 7-10, 2014, Beijing, China

Objectives:

✓ To report the latest research on integrated studies in Asia-Pacific region

✓ To promote the research of both natural and social scientists
✓ To promote the research by young scientists from the region
✓ To promote multi-disciplinary studies and the new ICSU-ISSC Future
Earth in Asia-Pacific region
✓ To discuss the implementation of the Future Earth initiative